Special Use Permit Proposals in the North Fork

The following document displays summary information for each of the proposed activities, dates for the activity, and a map of the route(s). There is a summary of maximum service days for each activity, (table below). The service days are summarized here just in the North Fork. Several of these proposals have some additional use proposed on Tally Lake Ranger District.

Note: A "service day " is defined by the number of individual clients being guided in one day, (or in a season), for example, If you have 10 people in an ATV tour for a day trip, and you have the same number each day, for 10 days in a row, that would be 100 service days.

HHGV 2020 Temporary Special Use Outfitting & Guiding Proposals							
Map #	Request Name	Locations (USFS Campgrounds, Routes with USFS Jurisdiction, and County Roads across USFS*)	Activities	Proposed Date Range	Max # per trip	Max # trips per day	Total 2020 service days (clients)
1	Whitefish Shuttle	Roads: 115, 315, 316, 317, 376, 909, 5207 (plus ~18 miles of County Road crossing USFS lands). Trails: 40, 266	Guided van, hiking, and biking tours	June 1 - Oct. 31	15	1	100
2	NW Adventure Sports	Roads: 115, 316, 1658. 9790.	Guided ATV tours	June 1 – Oct. 30	15	1	100
3	Adventure Cycling	Roads: 114, 115, 129, 888, 903, 966, 9558, 9714, 9719, 9745, 9814, 10182, 10229, 10381 (plus ~28 miles of County Road crossing USFS lands).	Guided bike tours	June 1 – Aug. 30	15	1	150
		Developed Campgrounds: Big Creek, Holland Lake, and Tuchuck Campgrounds.	Camping	July 1 – Aug. 30	15		
4	Cycling House	Roads: 115, (plus about 18 miles of County Road crossing USFS lands).	Guided bike tours	Sept. 8-13	20	1	40
5	Spotted Dog Cycling	Roads: 114, 115, (plus about 13 miles of the North Fork Road crossing USFS lands).	Guided bike tours	July 21-24	15	1	30

Map 1: Whitefish Van Shuttles

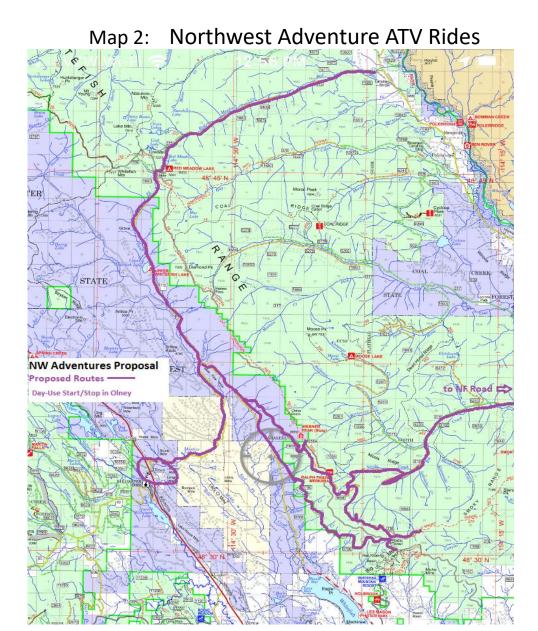


Roads: 115, 315, 316, 317, 376, 909, 5207 (plus ~18 miles of County Road crossing USFS lands). Trails: 40, 266

Guided van, hiking, and biking tours

June 1 -Oct. 31 15 people per trip max

1 trip per day max 100 service days max

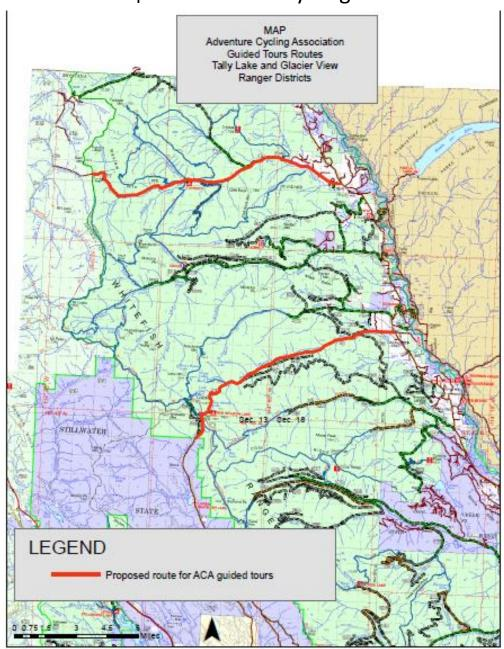


Route includes County Rd 486 to Pole Bridge – that road is not required to be permitted by FS.

Roads: 115, 316, 1658. 9790.

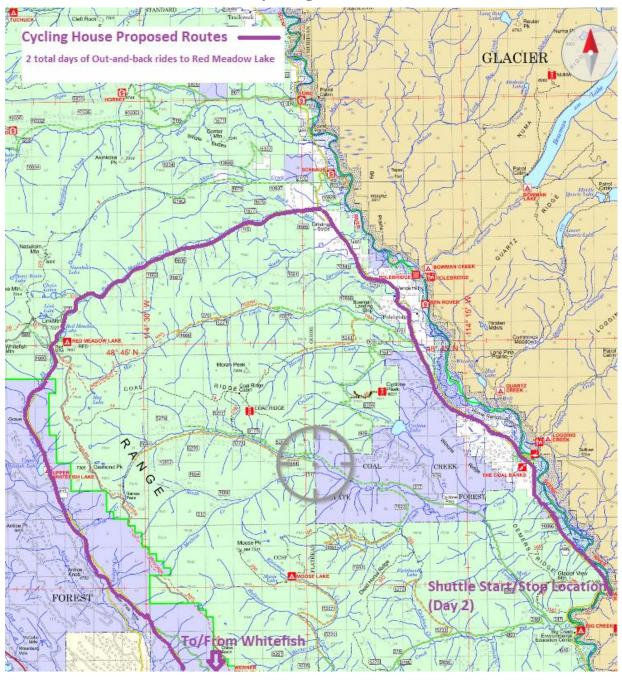
Guided ATV June 1 – per trip per day days max trip max

Map 3: Adventure Cycling



Route includes County Rd 486 to Pole Bridge, This Road is not required to be permitted by FS.

Map 4: Cycling House Bike Tours



Roads: 115, (plus about 18 miles of Guided bike County Road crossing USFS lands).

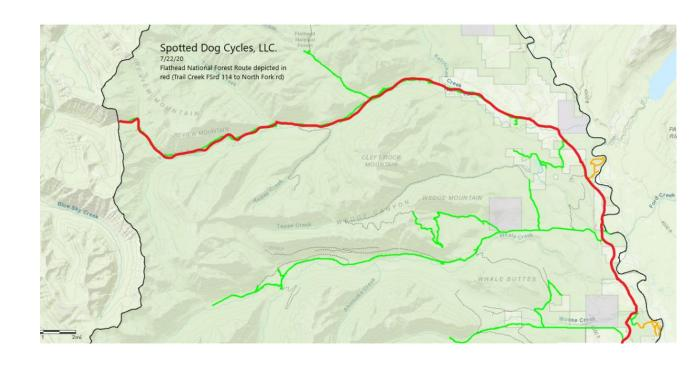
Sept. 8-13

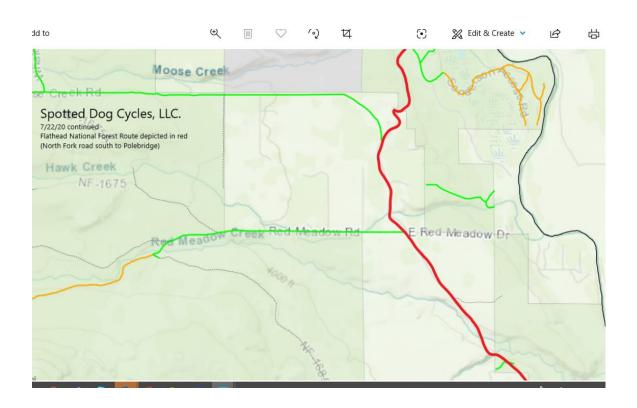
Sept. 8-13

people per trip per day max days max

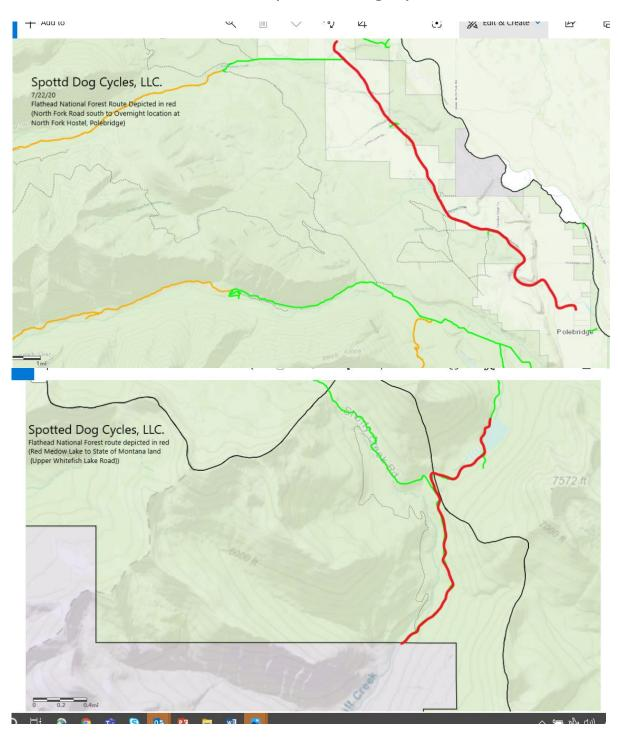
20

Map 5, (1 - 2 of 4): Spotted Dog Cycle





Map 5, (3-4 of 4): Spotted Dog Cycle



Roads: 114, 115, (plus about 13 miles of the North Fork Road crossing USFS lands).

Guided bike tours

July 21-24

15 people per da trip

max

1 trip per 30 service day max days max